



Ahoy me Hearties!



Geography-Oceans and Continents

Key understanding:

- To know the four compass points: north, east, south west
- To know the names of the oceans and where they are on a map or globe.
- To know what maps are used for in everyday life.

EQUATOR

South Pacific

To understand how to devise a simple map, adding symbols to create a simple key.

South

America

North Atlantic

South Atlantic







North Pacific

Indian

Oceania

North America



South America



Antarctica





Australia

Five oceans

Atlantic

Arctic

Southern

Pacific

Indian

Seven continents

Europe

Africa

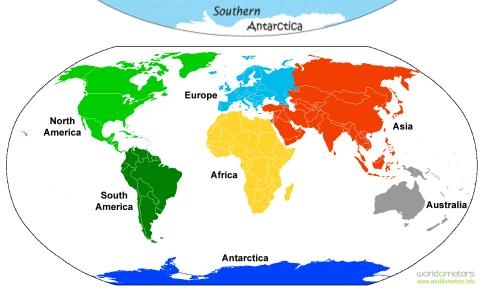
Asia

North America

South America

Australasia

Antarctica







Features of different continents:

Forests Deserts Mountains Glaciers





Key Vocabulary	
Continent	A large, solid area of land
Ocean	A huge body of salt water.
Мар	A map is a drawing that gives special information about an area.
Atlas	An atlas is a book of maps.
Globe	A globe is a ball-shaped object with a map of the world on it. It is usually fixed on a stand
Physical	Physical Features are the natural features on the Earth's surface.
features	
Forest	A forest is a large area where trees grow close together.
Desert	A waterless, desolate area of land with little or no plants, typically covered with sand.
Mountain	A mountain is a very high area of land with steep sides.
Glacier	A glacier is an extremely large mass of ice which moves very slowly, often down a mountain valley.

Types of maps

Physical maps show the physical features of an area such as major rivers and lakes, relief (shape) of the land, deserts and landforms, such as volcanoes.



Nautical maps are sometimes called navigation maps and are used by ships to safely navigate through natural and man-made obstacles above and below the seas. **Topographical maps** show the shape of the land. Contour lines show the height of land. Where the lines are close together, the relief of the land is very steep.

Compass Points

North East South West





Enquiry Questions

Why do we need to use maps?

What are the continents and how are they different?

Art: Collage and Painting

Katsushika Hokusai



Hokusai

Katsushika Hokusai was a famous Japanese artist. He was born in October 1760 in a city called Edo (which is now known as Tokyo). During the seventy years that he created art, he made over 35,000 paintings. He changed his name over thirty different times throughout his life. However, he was most well known as Hokusai.


<u>Ukiyo-e</u>


Ukiyo-e was a type of Japanese art that was very popular between the 1600s-1800s. Ukiyo-e roughly means 'pictures of the floating world' in Japanese.

Hokusai's Great Wave

The Great Wave, is a woodblock print by Hokusai. It was published sometime between 1829 and 1833. It is Hokusai's most famous work and is often considered the most recognisable work of Japanese art in the world.

Colour Mixing





	Art vocabulary
Collage	A piece of art made by sticking various different materials such as photographs and pieces of
	paper or fabric on to a backing.
Painting	The action or skill of using paint, either in a picture or as decoration.